Attachment 1

REGIONAL DISTRICT OF NANAIMO BYLAW NO. 1615.03, 2018

A Bylaw to Amend Regional District of Nanaimo Regional Growth Strategy Bylaw No. 1615, 2011

The Board of the Regional District of Nanaimo, in open meeting assembled, enacts as follows:

1) TITLE

This Bylaw may be cited as "Regional District of Nanaimo Regional Growth Strategy Amendment Bylaw No. 1615.03, 2018".

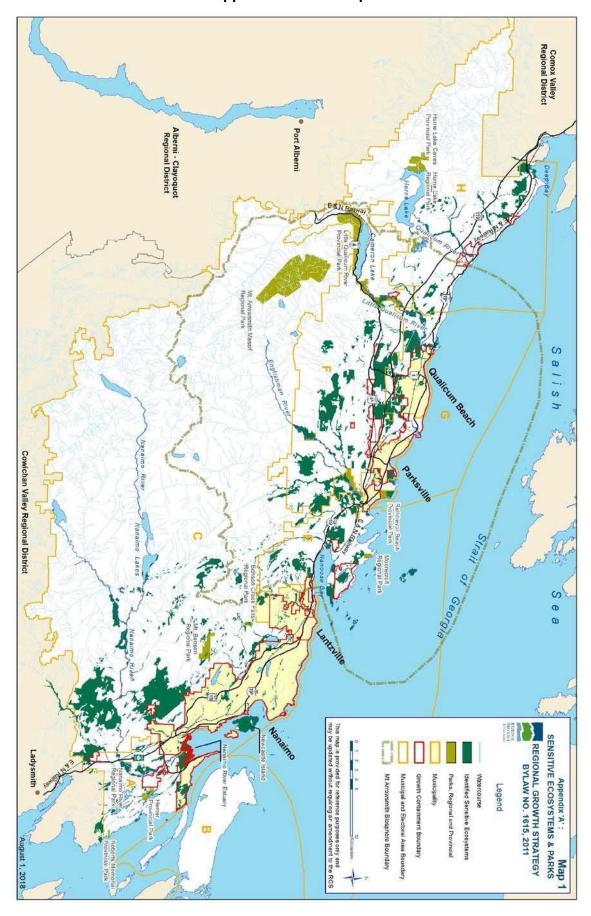
2) AMENDMENT

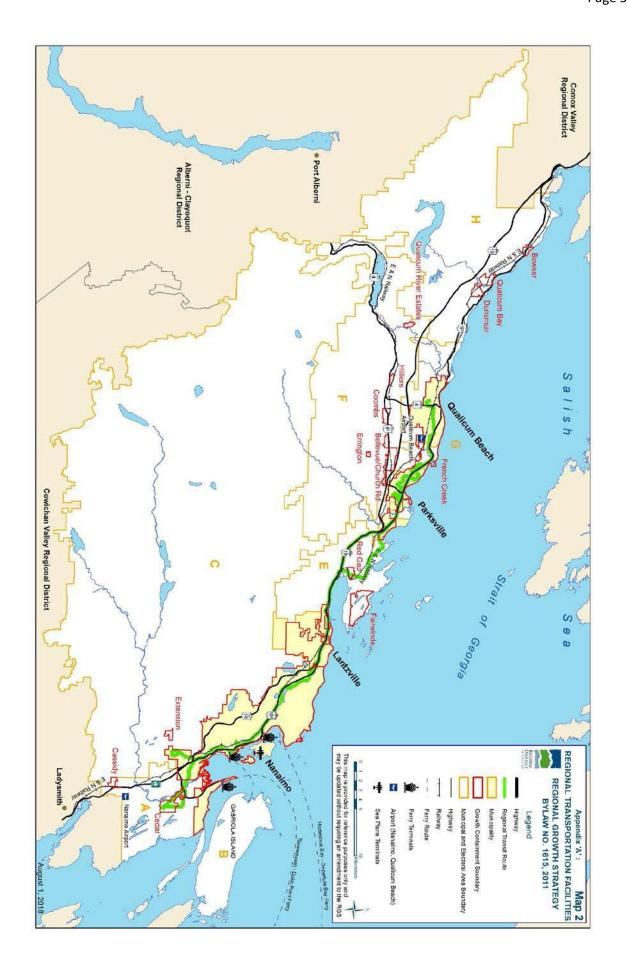
The "Regional District of Nanaimo Regional Growth Strategy Bylaw No. 1615, 2011", is hereby amended as follows:

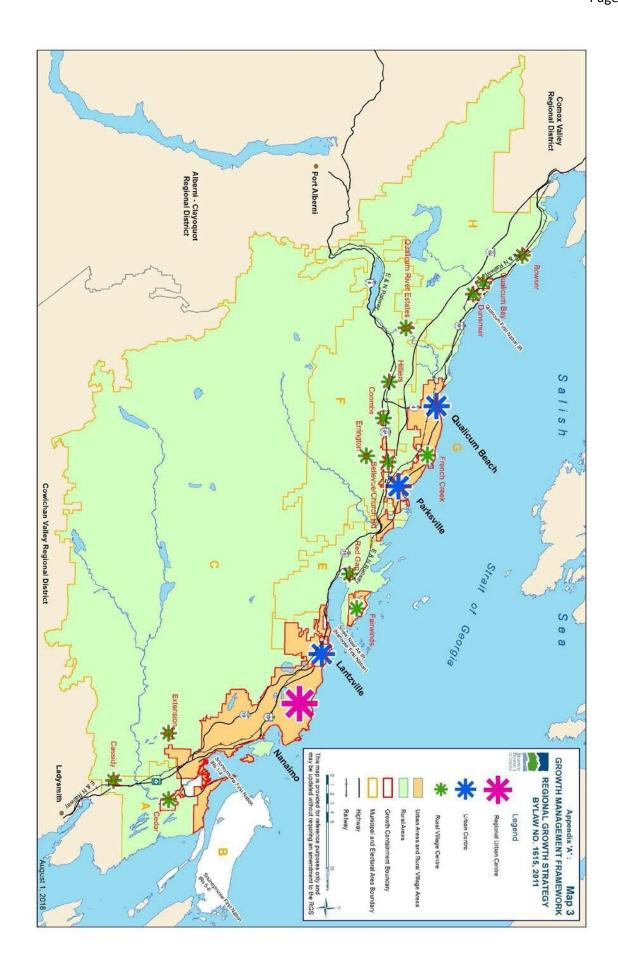
- a) Delete Appendix A, Maps 1, 2 and 5, and replace with Attachment 1, that show the Regional Growth Strategy Growth Containment Boundary is the same as the Town of Qualicum Beach municipal boundary.
- b) Delete Appendix A, Map 3 and Map 4, and replace with Attachment 2, that show the Regional Growth Strategy Growth Containment Boundary is the same as the Town of Qualicum Beach municipal boundary, and that all the land within the municipal boundary is shown as Urban Area.
- c) Delete Appendix B, Sheets 4, 5 and 6, and replace with Attachment 3, that shows the Regional Growth Strategy Growth Containment Boundary is the same as the Town of Qualicum Beach municipal boundary.

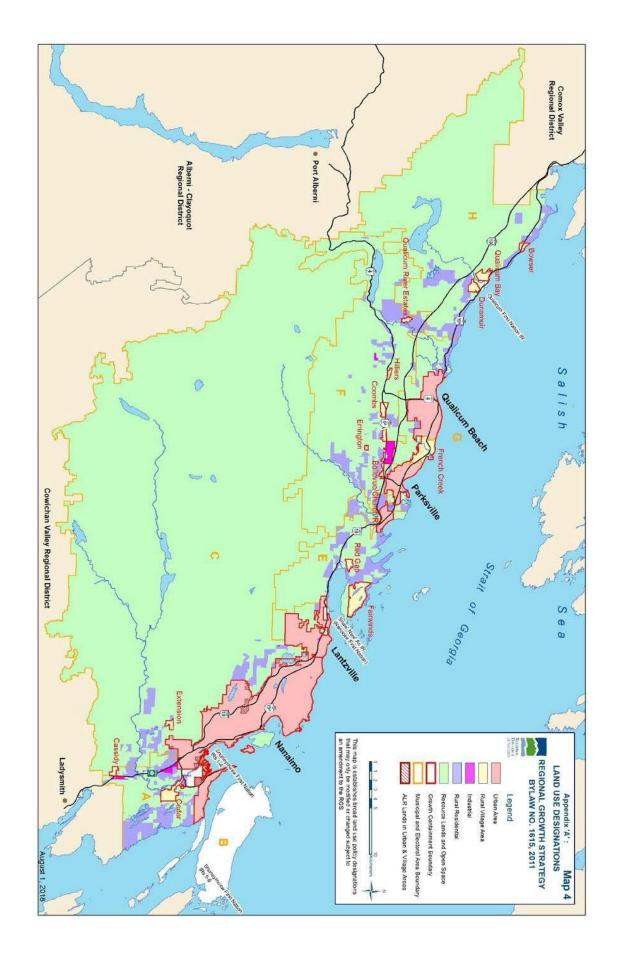
Adopted thisday of, 20 XX.	
Chair	

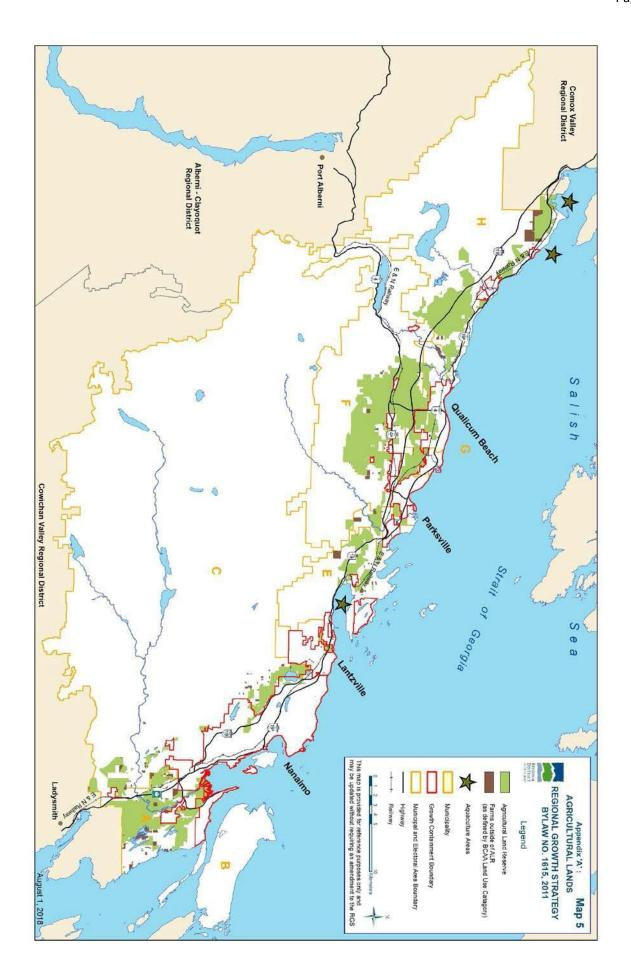
Appendix A: RGS Maps 1 to 5











COOMBS VILLAGE CENTRE STATION RD ALBERNI HIGHWAY 4A RAILWAY SHAWN RD **GRAFTON AVE** INLAND ISLAND HIGHWAY 19 Regional District of Nanaimo REGIONAL GROWTH STRATEGY BYLAW NO. 1615, 2011 Appendix 'B' :
Maps of
Growth Containment Boundaries BELLEVUE / CHURCH RD RURAL SEPARATION AREA **ERRINGTON RD** ERRINGTON VILLAGE CENTRE ı Agricultural Land Reserve **Growth Containment Boundary** CHURCH RD GRAFTON AVE T RAILWAY August 1, 2018 Sheet 4 of 16

Appendix B: RGS Sheets 4 to 6

